### **ORDINANCE NO. 8217**

AN ORDINANCE AUTHORIZING AND PROVIDING FOR THE ACQUISITION OF LANDS OR INTERESTS THEREIN BY CONDEMNATION FOR THE U.S. 73 (CHOCTAW TO SENECA) IMPROVEMENT PROJECT, IN THE CITY OF LEAVENWORTH, KANSAS.

WHEREAS, on May 9, 2023, and pursuant to K.S.A. 26-201, the Governing Body of the City of Leavenworth, Kansas, did by Resolution No. B-2336 declare the necessity for, and authorize the completion of, surveys and descriptions of lands or interests therein to be condemned by the City, for use by the City for rights-of-way, permanent easements, landscape easements, temporary construction easements, and other interests in real property, including but not limited to for the completion of the Leavenworth CCLIP-PR (U.S. 73 from Choctaw to Seneca), KDOT Project No. 052 KA05590-01, and City project no. 2020-939 project, as shown on the plan documents therefor (the "Project"); and

**WHEREAS,** Resolution No. B-2336 was published once in the official City newspaper as shown in Exhibit A, which is attached hereto and incorporated herein by reference; and

WHEREAS, surveys and legal descriptions of the lands or interests therein to be condemned have been made and prepared by a competent engineer and filed with the City Clerk, such legal descriptions and interests being as shown and/or described on Exhibit B, which is attached hereto and incorporated herein by this reference;

### NOW, THEREFORE, BE IT ORDAINED BY THE GOVERNING BODY OF THE CITY OF LEAVENWORTH, KANSAS:

**Section 1:** It is hereby authorized and provided that the above-described lands and interests be acquired by condemnation pursuant to K.S.A. 26-201 and K.S.A. 26-501, *et seq.*, for the above-described purposes.

**Section 2:** This ordinance shall take effect and be in force from and after its publication in the official city newspaper as provided by law.

**PASSED and APPROVED** by the Governing Body on the 13<sup>th</sup> day of June, 2023.

	/s/ Jermaine Wilson Jermaine Wilson, Mayor
{SEAL}	
ATTEST:	
/s/ Sarah Bodensteiner Sarah Bodensteiner, CMC, City Clerk	

[Resolution No. B-2336--Proof of Publication]

### Leavenworth Times Affidavit of Publication

(Published in the Leavenworth Times on May 13,

RESOLUTION NO. B-2336
A RESOLUTION DECLAR-ING THE NECESSITY TO APPROPRIATE PRIVATE PROPERTY CONNECTED WITH THE U.S. 73 (CHOCTAW TO SENECA) IMPROVEMENT PROJECT, FOR THE USE OF THE CITY AND AUTHORIZING S. U.R. V.E. Y.S. A.N.D. DESCRIPTIONS OF LAND OR INTERESTS TO BE CONDEMNED TO BE PREPARED. WHEREAS, the City of Leavenworth, Kansas, intends to undertake certain street and other public improvements, generally described as Leavenworth CCLIP-PR (U.S. 73 from Chioctaw to Seneca), KDOT Project No. 052 KA05590-01, and City project no. 2020-939, as shown on the plan documents therefor (the "Project"), and in furtherance thereof, the City shall require certain easements and/or rights-of-way; and WHEREAS, pursuant to K.S.A. 26-201, whenever it shall be deemed necessary by the governing body of

city to appropriate private property for the use of the city for any purpose whatsoever, the governing body shall by resolution declare such necessity and authorize a survey and description of the land or interest to be condemned to be made by a licensed land surveyor or a professional engineer who is competent to conduct a land survey and filed with the city clerk.
NOW, THEREFORE, BE IT
RESOLVED BY THE GOVERNING BODY OF THE
CITY OF LEAVENWORTH,
KANSAS: Section 1: That
the Governing Body does
hereby deem it necessary to
appropriate private property appropriate private property for the use of the City for the purposes of rights-of-way, permanent easements, landscape easements, temporary construction easements, and other interests in real prop-erty to complete the Project. Section 2: That the Governing Body does hereby authorize a survey and description of the lands or interests to be condemned to be made by a licensed land surveyor or a pro-fessional engineer who is competent to conduct land surveys, the same to be filed with the City Clerk. Section 3. That the City Clerk shall cause this Resolution to be published once in the official city newspaper as provided by K.S.A. 26-201. Section 4: by K.S.A. 26-201. Section 4.
This Resolution shall be effective upon its adoption by the City Commission of the City of Leavenworth, Kansas. PASSED AND Kansas. ADOPTED ADOPTED by the City of the City of Leavenworth, Kansas, this 9th day of May, 2023. Jermaine Wilson, Mayor (SEAL) ATTEST Sarah Mayor Bodensteiner, CMC, City

I, Tammy Lawson, of lawful age, being first duly sworn on oath, states, that she is a Legal Representative of the Times, a daily newspaper, printed and published in Leavenworth, Leavenworth County, Kansas, that said newspaper has been published for at least Fifty (50) Times a year and has been so published for at least five (5) years prior to the first publication of the attached Notice that said newspaper has a general paid circulation on a monthly and yearly basis in Leavenworth County, Kansas and is not a trade, religious or fraternal publication and has been printed and published in Leavenworth County, Kansas and has a general paid circulation in said County. The attached Notice was published on the following dates in a regular issue of said newspaper.

Publication was made on the 13th day of May, 2023.

WITNESS my hand this 19th day of May, 2023.

Legal Representative

Subscribe and sworn before me, this <u>19</u> day of

11/ay, 20 33.

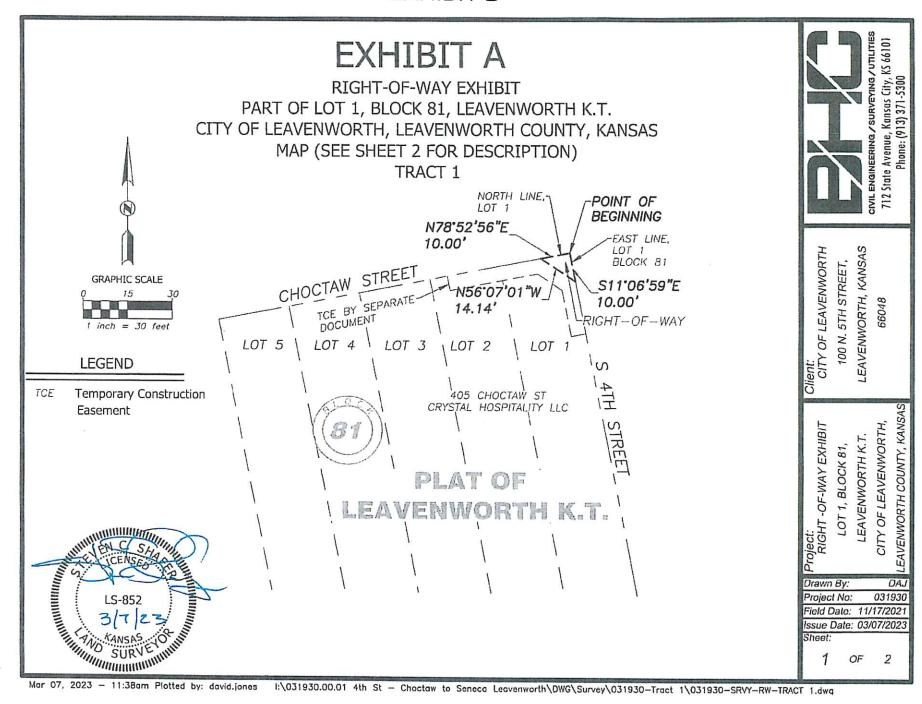
Notary Public

My Commission Expires:

REBECCA A. BROOM
Notary Public - State of Kansas
My Appl. Expires 67 13

### EXHIBIT B

[Surveys and Legal Descriptions]



RIGHT-OF-WAY EXHIBIT PART OF LOT 1, BLOCK 81, LEAVENWORTH K.T. CITY OF LEAVENWORTH, LEAVENWORTH COUNTY, KANSAS DESCRIPTION (SEE SHEET 1 FOR MAP) TRACT 1

A Tract of land for the purposes of a Right-of-Way Easement, being a part of Lot 1, Block 81, LEAVENWORTH K.T., a subdivision of land in the City of Leavenworth, Leavenworth County, Kansas recorded December 20th, 1854, said Tract being more particularly described by Steven C. Shafer, LS-852, with BHC, CLS 175, by metes and bounds as follows:

(Note: For course orientation the bearings in this description are based on the East line of Lot 1, Block 81 having a bearing of South 11° 06' 59" East, referenced to the Kansas State Plane Coordinate System, North Zone, NAD83.)

BEGINNING at the Northeast corner of said Lot 1;

Thence South 11° 06' 59" East, 10.00 feet, on the East line of said Lot 1;

Thence North 56° 07' 01" West, 14.14 feet, to the North line of said Lot 1;

Thence North 78° 52' 56" East, 10.00 feet, on the North line of said Lot 1, to the POINT OF BEGINNING, said Tract containing 50 square feet or 0.0011 acres.



Sheet:	- 1
	- 1
	- 1

2 OF 2

rawn By

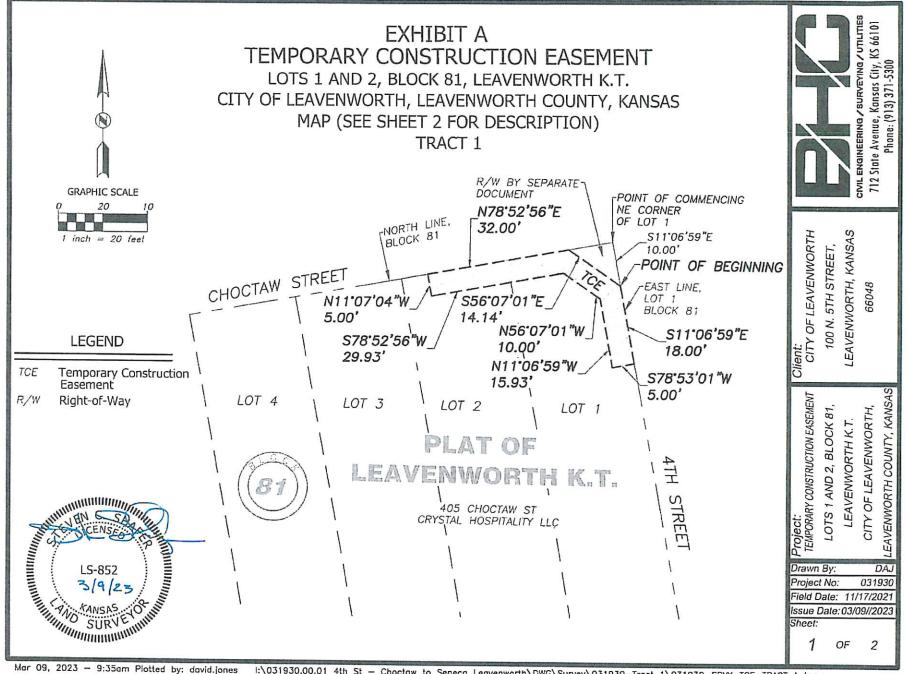
Project:

RIGHT-OF-WAY EXHIBIT LOT 1, BLOCK 81, LEAVENWORTH K.T. CITY OF LEAVENWORTH, LEAVENWORTH COUNTY, KANSAS Client:

CITY OF LEAVENWORTH 100 N. 5TH STREET, LEAVENWORTH, KANSAS 66048



Phone: (913) 371-5300



## 2023 — 9:37am Plotted by: david.janes I:\0

60

Mar

### EXHIBIT A

### TEMPORARY CONSTRUCTION EASEMENT

LOTS 1 AND 2, BLOCK 81, LEAVENWORTH K.T.
CITY OF LEAVENWORTH, LEAVENWORTH COUNTY, KANSAS
DESCRIPTION (SEE SHEET 1 FOR MAP)

### TRACT 1

A Tract of land for the purposes of a Temporary Construction Easement, being a part of Lots 1 and 2, Block 81, LEAVENWORTH K.T., a subdivision of land in the City of Leavenworth, Leavenworth County, Kansas recorded December 20th, 1854, said Tract being more particularly described by Steven C. Shafer, LS-852, with BHC, CLS 175, by metes and bounds as follows:

(Note: For course orientation the bearings in this description are based on the East line of Lot 1, Block 81, having a bearing of South 11° 06' 59" East, referenced to the Kansas State Plane Coordinate System, North Zone, NAD83.)

COMMENCING at the Northeast corner of said Lot 1, Block 81;

Thence South 11° 06' 59" East, 10.00 feet, on the East line of said Lot 1, to the POINT OF BEGINNING of said Tract herein described;

Thence South 11° 06' 59" East, 18.00 feet, continuing on said East line;

Thence South 78° 53' 01" West, 5.00 feet;

Thence North 11° 06' 59" West, 15.93 feet;

Thence North 56° 07' 01" West 10.00 feet;

Thence South 78° 52' 56" West, 29.93 feet;

Thence North 11° 07' 04' West, 5.00 feet, said North line, Block 81;

Thence North 78° 52' 56" East, 32.00 feet, on said North line;

Thence South 56° 07' 01" East, 14.14 feet, to the East line, to the POINT OF BEGINNING, said Tract containing 300 square feet or 0.0069 acres.

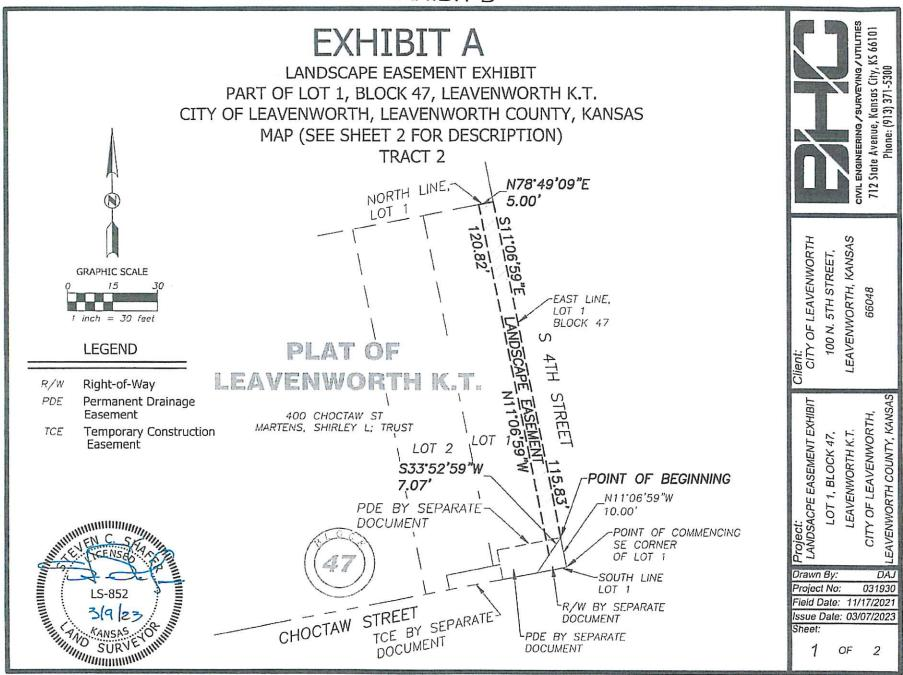


Sheet:	DAJ	031930	17/2021	/09/2023	
2			11	: 03	
OF	By:	t No	Date	Date	

Project:
TEMPORARY CONSTRUCTION EASEMENT
LOTS 1 AND 2, BLOCK 81,
LEAVENWORTH K.T.
CITY OF LEAVENWORTH,

LEAVENWORTH COUNTY, KANSAS





LANDSCAPE EASEMENT EXHIBIT
PART OF LOT 1, BLOCK 47, LEAVENWORTH K.T.
CITY OF LEAVENWORTH, LEAVENWORTH COUNTY, KANSAS
DESCRIPTION (SEE SHEET 1 FOR MAP)
TRACT 2

A Tract of land for the purposes of a Landscape Easement, being a part of Lot 1, Block 47, LEAVENWORTH K.T., a subdivision of land in the City of Leavenworth, Leavenworth County, Kansas recorded December 20th, 1854, said Tract being more particularly described by Steven C. Shafer, LS-852, with BHC, CLS 175, by metes and bounds as follows:

(Note: For course orientation the bearings in this description are based on the East line of Lot 1, Block 47 having a bearing of South 11° 06' 59" East, referenced to the Kansas State Plane Coordinate System, North Zone, NAD83.)

COMMENCING at the Southeast corner of Lot 1, Block 47;

Thence North 11° 06' 59" West, 10.00 feet, on the East line of Lot 1, to the POINT OF BEGINNING of Tract herein described;

Thence South 33° 52' 59" West, 7.07 feet;

Thence North 11° 06 59" West, 120.82 feet, parallel to the East line of said Lot 1, to a point on the North line of said Lot 1;

Thence North 78° 49' 09" East, 5.00 feet, on the North line of said Lot 1, to the Northeast corner of said Lot 1;

Thence South 11° 06' 59" East, 115.83 feet, on the East line of said Lot 1, to the POINT OF BEGINNING, said Tract containing 592 square feet or 0.0136 acres.




Sheet:	DAJ	031930	11/17/2021	03/07/2023	
OF 2	m By:	ect No:	Date:	: Date:	

60

Mar

Project:
LANDSCAPE EASEMENT
LOT 1, BLOCK 47,
LEAVENWORTH K.T.
CITY OF LEAVENWORTH,
LEAVENWORTH COUNTY, KANSAS





# I:\031930.00.01 4th St — Chactaw to Seneca Leavenwarth\DWG\Survey\031930—Tract 2\031930—SRVY—PDE—Tract 2.dwg 2023 - 9:46am Plotted by: david.jones

### EXHIBIT A

PERMANENT DRAINAGE EASEMENT PART OF LOT 1, BLOCK 47, LEAVENWORTH K.T. CITY OF LEAVENWORTH, LEAVENWORTH COUNTY, KANSAS DESCRIPTION (SEE SHEET 1 FOR MAP) TRACT 2

A Tract of land for the purpose of a Permanent Drainage Easement, being a part of Lot 1, Block 47, LEAVENWORTH K.T., a subdivision of land in the City of Leavenworth, Leavenworth County, Kansas recorded December 20th, 1854, said Tract being more particularly described by Steven C. Shafer,

(Note: For course orientation the bearings in this description are based on the South line of Lot 1, Block 47, having a bearing of South 78° 52' 56" West, and are referenced to the Kansas State Plane Coordinate System, North Zone, NAD83.)

COMMENCING at the Southeast corner of Lot 1, Block 47;

LS-852, with BHC, CLS 175, by metes and bounds as follows:


Thence South 78° 52' 56" West, 10.00 feet, on the South line of said Lot 1, to the POINT OF BEGINNING of said Tract herein described;

Thence South 78° 52' 56" West, 11.73 feet, on the South line of said Lot 1;

Thence North 11°07' 04" West, 10.00 feet;

Thence North 78°52' 56" East, 21.69 feet, to the East line of said Lot 1;

Thence South 33° 52' 59" West, 14.14 feet, to the POINT OF BEGINNING, said Tract containing 167 square feet or 0.0038 acres



Sheet:	12	0	F	83	Project:
	à	3193	1/202	1/202	PERMANENT DRAINAGE EASEMENT
2		Ö	11/17	33/10	LOT 1, BLOCK 47
OF	ı.	9	e.	te:	LEAVENWORHT K.T.
2	W B	ect A	1 Da	e Da	CITY OF LEAVENWORTH,
	Drai	Proj	Field	Issn	LEAVENWORTH COUNTY, KANSAS

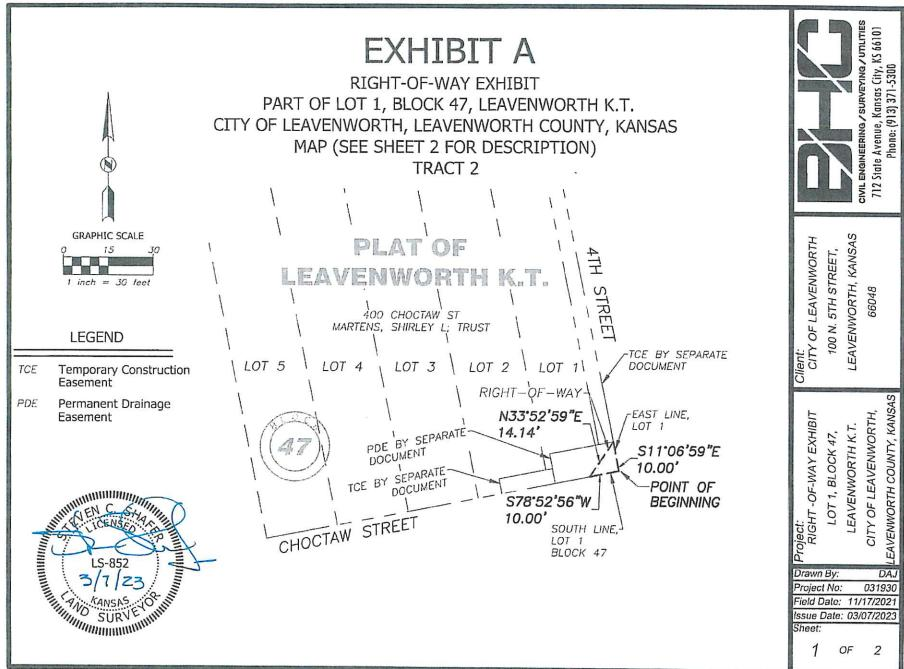
10,

Mar

CITY OF LEAVENWORTH 100 N. 5TH STREET, LEAVENWORTH, KANSAS 66048



Phone: (913) 371-5300



## I:\031930.00.01 4th St - Chactaw to Seneca Leavenworth\DWG\Survey\031930—Tract 2\031930—SRVY—RW—TRACT 2.dwg - 12:01pm Plotted by: david.jones

2023

07,

### EXHIBIT A

RIGHT-OF-WAY EXHIBIT
PART OF LOT 1, BLOCK 47, LEAVENWORTH K.T.
CITY OF LEAVENWORTH, LEAVENWORTH COUNTY, KANSAS
DESCRIPTION (SEE SHEET 1 FOR MAP)
TRACT 2

A Tract of land for the purposes of a Right-of-Way Easement, being a part of Lot 1, Block 47, LEAVENWORTH K.T., a subdivision of land in the City of Leavenworth, Leavenworth County, Kansas recorded December 20th, 1854, said Tract being more particularly described by Steven C. Shafer, LS-852, with BHC, CLS 175, by metes and bounds as follows:

(Note: For course orientation the bearings in this description are based on the South line of Lot 1, Block 47 having a bearing of South 78° 52' 56" West, referenced to the Kansas State Plane Coordinate System, North Zone, NAD83.)

BEGINNING at the Southeast corner of said Lot 1, Block 47;

Thence South 78° 52' 56" West, 10.00 feet, on the South line of said Lot 1;

Thence North 33° 52' 59" East, 14.14 feet, to the East line of said Lot 1;

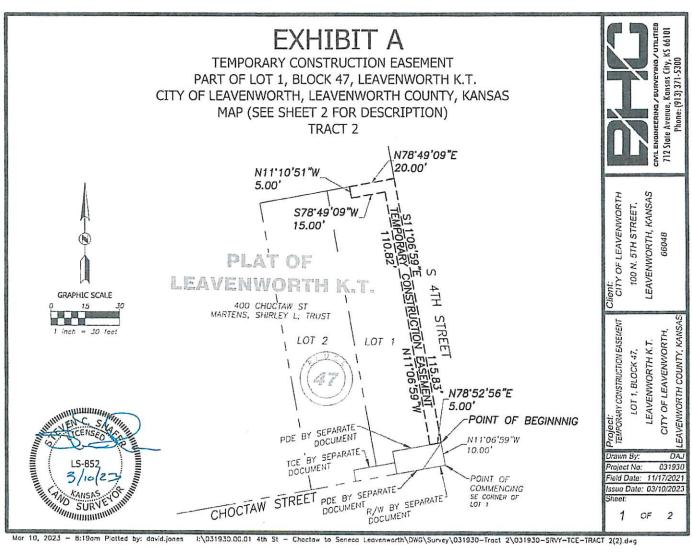
Thence South 11° 06' 59" East, 10.00 feet, on the East line of said Lot 1, to the POINT OF BEGINNING, said Tract containing 50 square feet.



***************************************	-			-	
Sheet:	13	30	21	23	Project:
	0	319,	720	720	RIGHT-OF-WAY EXHIBIT
2		Ó	11/17	33/07	LOT 1, BLOCK 47,
OF	خا	.; Qo:	te:	ite: (	LEAVENWORTH K.T.
2	Iwn B	ject A	ld Da	ue Da	CITY OF LEAVENWORTH,

[음[윤[윤] LEAVENWORTH COUNTY, KANSAS





Mar 10, 2023 - 8:19am Pictled by: david.jones I:\031930.00.01 4th St - Chactaw to Seneca Leavenworth\DWG\Survey\031930-Tract 2\031930-SRVY-TCE-TRACT 2(2).dwg

## - Choctaw to Seneca Leavenworth\DWG\Survey\031930-Tract 2\031930-SRVY-TCE-TRACT 2(2).dwg I:\031930.00.01 4th St david.jones

## 10, 2023 - 8:24am Plotted by:

Mar

### EXHIBIT A

TEMPORARY CONSTRUCTION EASEMENT PART OF LOT 1, BLOCK 47, LEAVENWORTH K.T. CITY OF LEAVENWORTH, LEAVENWORTH COUNTY, KANSAS DESCRIPTION (SEE SHEET 1 FOR MAP) TRACT 2

A Tract of land for the purposes of a Temporary Construction Easement, being a part of Lot 1, Block 47, LEAVENWORTH K.T., a subdivision of land in the City of Leavenworth, Leavenworth County, Kansas recorded December 20th, 1854, said Tract being more particularly described by Steven C. Shafer, LS-852, with BHC, CLS 175, by metes and bounds as follows:

(Note: For course orientation the bearings in this description are based on the East line of Lot 1, Block 47, having a bearing of South 11° 06' 59" East, referenced to the Kansas State Plane Coordinate System, North Zone, NAD83.)

COMMENCING at the Southeast Corner of said Lot 1, Block 47;

Thence North 11° 06' 59" West, 10.00 feet, on said East line of Lot 1, to the POINT OF BEGINNING said Tract herein described;

Thence North 78° 52' 56" East, 5.00 feet, departing said East line of Lot 1;


Thence North 11° 06' 59" West, 110.82 feet, parallel to said East line of Lot 1;

Thence South 78° 49' 09" West, 15.00 feet, parallel to the North line of said Lot 1;

Thence North 11° 10' 51" West, 5.00 feet, to a point on said North line of Lot 1;

Thence North 78° 49' 09" East, 20.00 feet, on said North line of Lot 1, to the Northeast Corner of said Lot 1;

Thence South 11° 06' 59" East, 115.83 feet, on said East line of Lot 1, to the POINT OF BEGINNING, said Tract containing 653 square feet, or 0.0150 acres.



-	-	-	1000	-	
Sheet:	13	18	2	3	Project:
	à	319.	7/20	7/20	TEMPORARY CONSTRUCTION EASEMENT
2		0	11/1	33/1	LOT 1, BLOCK 47,
OF	1	ë	te:	ite: (	LEAVENWORTH K.T.
2	Wn B	ect !	d Da	e Da	CITY OF LEAVENWORTH,
	Dra	Proj	Fiel	ISSI	LEAVENWORTH COUNTY, KANSAS

CITY OF LEAVENWORTH 100 N. 5TH STREET. LEAVENWORTH, KANSAS 66048



Phone: (913) 371-5300



## Saneca Leavenworth\DWG\Survey\031930—Tract 2\031930—SRVY—TCE—TRACT 2.dwg Choctaw to ij - 9:47am Plotted by: david.janes 1:\031930.00.01 4th

2023

08,

### **EXHIBIT A**

TEMPORARY CONSTRUCTION EASEMENT
PART OF LOTS 1 AND 2, BLOCK 47, LEAVENWORTH K.T.
CITY OF LEAVENWORTH, LEAVENWORTH COUNTY, KANSAS
DESCRIPTION (SEE SHEET 1 FOR MAP)

### TRACT 2

A Tract of land for the purposes of a Temporary Construction Easement, being part of Lots 1 and 2, Block 47, LEAVENWORTH K.T., a subdivision of land in the City of Leavenworth, Leavenworth County, Kansas recorded December 20th, 1854, said Tract being more particularly described by Steven C. Shafer, LS-852, with BHC, CLS 175, by metes and bounds as follows:

(Note: For course orientation, the bearings in this description are based on the North Right-of-Way line of Choctaw Street, having a bearing of South 78° 52' 56" West, referenced to the Kansas State Plane Coordinate System, North Zone, NAD83.)

COMMENCING at the Southeast Corner of Lot 1, Block 47;

Thence South 78° 52' 56" West, 21.73 feet, on the North Right-of-Way line of Choctaw Street, to the POINT OF BEGINNING, said Tract herein described;

Thence South 78° 52' 56" West, 18.27 feet, continuing on said North Right-of-Way line of Choctaw Street;

Thence North 11° 07' 04" West, 5.00 feet;

Thence North 78° 52' 56" East, 18.27 feet;

Thence South 11° 07′ 04" East, 5.00 feet, to said Right-of-Way line of Choctaw Street, to the POINT OF BEGINNING, said Tract containing 91 square feet or 0.0021 acres.

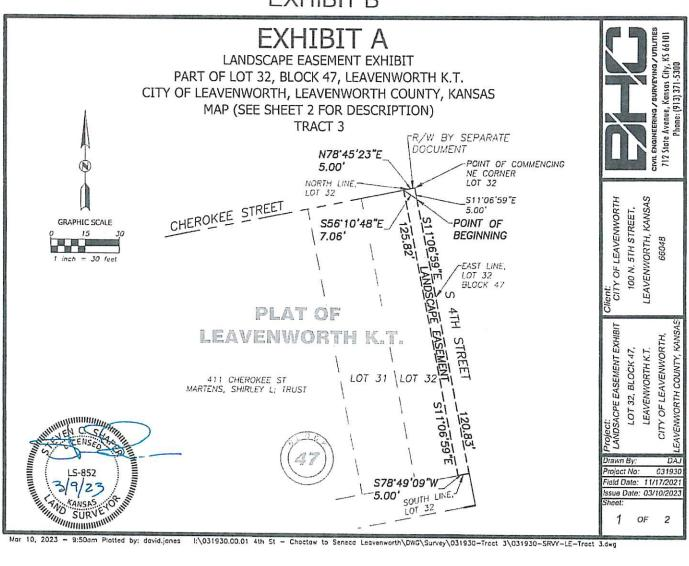


2) Speet: DAJ (2) (2) (3) (3) (4) (4) (4) (5) (4) (5) (5) (6) (7) (7) (7) (7) (7) (7) (7) (7) (7) (7	CONTRACTOR STATE	- Spression	-	or other designation of	-
OF : 9 9	Sheet:	DAJ	031930	1/17/2021	3/08/2023
	OF	خا	.;	ate: 1	ite: C

Project:
TEMPORARY CONSTRUCTION EASEMENT
LOTS 1 AND 2, BLOCK 47,
LEAVENWORTH K.T.
CITY OF LEAVENWORTH,

LEAVENWORTH COUNTY, KANSAS





I:\031930.00.01 4th St - Choctaw to Seneca Leavenworth\DWG\Survey\031930-Tract 3\031930-SRYY-LE-Tract 3.dwg

LANDSCAPE EASEMENT EXHIBIT
PART OF LOT 32, BLOCK 47, LEAVENWORTH K.T.
CITY OF LEAVENWORTH, LEAVENWORTH COUNTY, KANSAS
DESCRIPTION (SEE SHEET 1 FOR MAP)
TRACT 3

A Tract of land for the purposes of a Landscape Easement, being a part of Lot 32, Block 47, LEAVENWORTH K.T., a subdivision of land in the City of Leavenworth, Leavenworth County, Kansas recorded December 20th, 1854, said Tract being more particularly described by Steven C. Shafer, LS-852, with BHC, CLS 175, by metes and bounds as follows:

(Note: For course orientation the bearings in this description are based on the East line of Lot 32, Block 47, having a bearing of South 11° 06' 59" East, referenced to the Kansas State Plane Coordinate System, North Zone, NAD83.)

COMMENCING at the Northeast corner of said Lot 32, Block 47;


Thence South 11° 06' 59" East, 5.00 feet, on the East line of said Lot 32, to the POINT OF BEGINNING of Tract herein described;

Thence South 11° 06' 59" East, 120.83 feet, on said East line, to the Southeast corner of Lot 32;

Thence South 78° 49' 09" West, 5.00 feet, on the South line of Lot 32, Block 47;

Thence South 11° 06' 59" East, 125.82 feet, to the North line of said Lot 32;

Thence South 56° 10' 48" East, 7.06 feet, to the POINT OF BEGINNING, said Tract containing 617 square feet or 0.0142 acres.

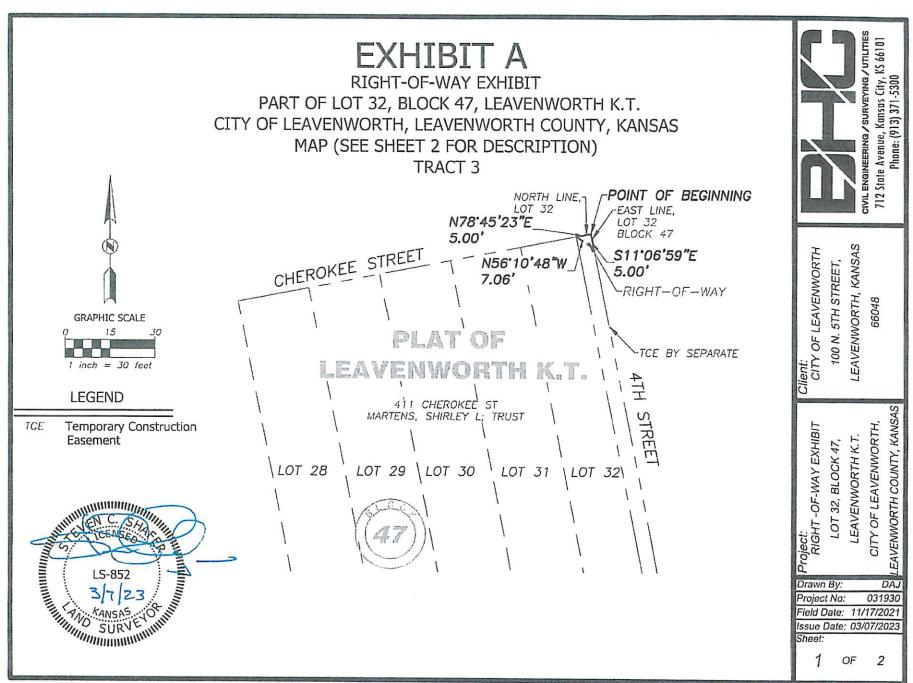


			-		_
Sheet: 2	DAJ	031930	11/17/2021	03/09/2023	
OF 2	wn By:	ect No:	d Date:	e Date:	

Project:
LANDSCAPE EASEMENT
LOT 32, BLOCK 47,
LEAVENWORTH K.T.
CITY OF LEAVENWORTH,

몸은: 로 LEAVENWORTH COUNTY, KANSAS





# I:\031930.00.01 4th St — Choctaw to Seneca Leavenworth\DWG\Survey\031930—Tract 3\031930—SRVY—RW—TRACT 3.dwg

## 12:49pm Plotted by: david.jones

2023

07,

### Drawn By: DAJ Project No: 031930 Field Date: 11/17/2021

### EXHIBIT A

RIGHT-OF-WAY EXHIBIT
PART LOT 32, BLOCK 47, LEAVENWORTH K.T.
CITY OF LEAVENWORTH, LEAVENWORTH COUNTY, KANSAS
DESCRIPTION (SEE SHEET 1 FOR MAP)
TRACT 3

A Tract of land for the purposes of a Right-of-Way Easement, being a part of Lot 32, Block 47, LEAVENWORTH K.T., a subdivision of land in the City of Leavenworth, Leavenworth County, Kansas recorded December 20th, 1854, said Tract being more particularly described by Steven C. Shafer, LS-852, with BHC, CLS 175, by metes and bounds as follows:

(Note: For course orientation the bearings in this description are based on the East line of Lot 32, Block having a bearing of South 11° 06' 59" East, referenced to the Kansas State Plane Coordinate System, North Zone, NAD83.)

BEGINNING at the Northeast corner of said Lot 32, Block 47;

Thence South 11° 06' 59" East, 5.00 feet, on the East line of said Lot 32;

Thence North 56° 10' 48" West, 7.06 feet, to the North line of said Lot 32;

Thence North 78° 45' 23" East, 5.00 feet, on the North line of said Lot 32, to the POINT OF BEGINNING, said Tract containing 13 square feet or 2.9844 acres .



RIGHT-OF-WAY EXHIBIT

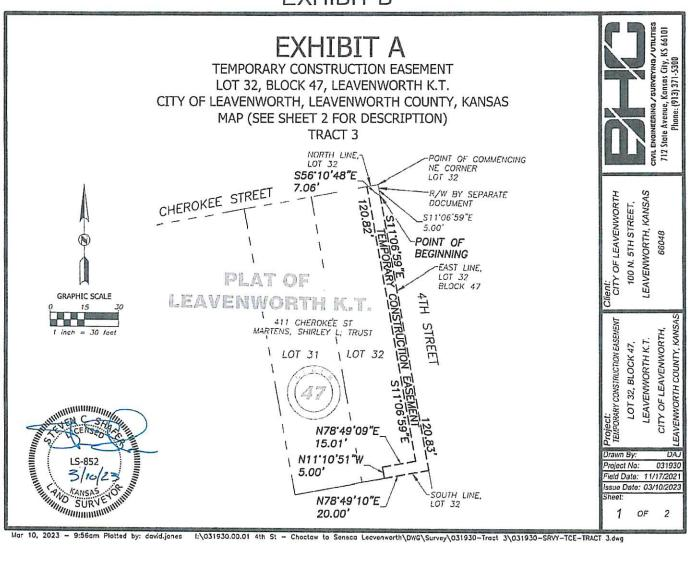
LOT 32, BLOCK 47,

LEAVENWORTH K.T.

CITY OF LEAVENWORTH,

LEAVENWORTH COUNTY, KANSAS





### david.jones - 9:55am Plotted by:

2023

10,

Mar

### EXHIBIT A

TEMPORARY CONSTRUCTION EASEMENT LOT 32, BLOCK 47, LEAVENWORTH K.T. CITY OF LEAVENWORTH, LEAVENWORTH COUNTY, KANSAS DESCRIPTION (SEE SHEET 1 FOR MAP) TRACT 3

A Tract of land for the purposes of a Temporary Construction Easement, being a part of Lot 32, Block 47, LEAVENWORTH K.T., a subdivision of land in the City of Leavenworth, Leavenworth County, Kansas recorded December 20th, 1854, said Tract being more particularly described by Steven C. Shafer, LS-852, with BHC, CLS 175, by metes and bounds as follows:

(Note: For course orientation the bearings in this description are based on the East line of Lot 32, Block 47, having a bearing of South 11° 06' 59" East, referenced to the Kansas State Plane Coordinate System, North Zone, NAD83.)

COMMENCING at the Northeast corner of said Lot 32, Block 47;

Thence South 11° 06' 59" East, 5.00 feet, continuing on the East line of said Lot 32, to the POINT OF BEGINNING of said Tract herein described;

Thence South 11° 06' 59" East, 120.83 feet, continuing on said East line;

Thence South 78° 49' 10" West, 20.00 feet, on the South line of said Lot 32;

Thence North 11° 10' 51" West, 5.00 feet;

Thence North 78° 49' 09" East, 15.01 feet;

Thence North 11° 06' 59" West, 120.82 feet, parallel to said East line of Lot 32, to a point on the North line of said Lot 32;

Thence South 56° 10' 48" East, 7.06 feet, to the POINT OF BEGINNING, said Tract containing 702 square feet, or 0.0161 acres.

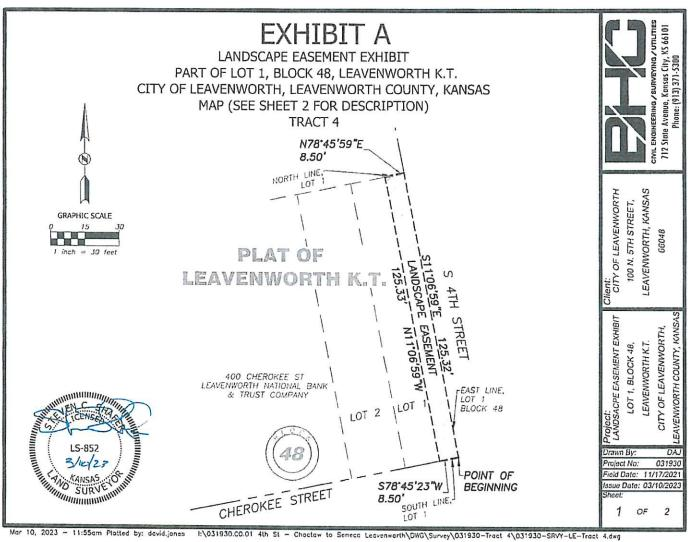


Sheet:	12	30	17	23	Project:
	0	319.	/20	/207	TEMPORARY CONSTRUCTION EASEMENT
2		03	11/17	03/10	LOT 32, BLOCK 47,
OF.	ا ا	.o.	e.	te:	LEAVENWORTH K.T.
2	Wn B	ect N	d Dat	e Da	CITY OF LEAVENWORTH,
	Dra	Proj	Fiel	Issu	LEAVENWORTH COUNTY, KANSAS

CITY OF LEAVENWORTH 100 N. 5TH STREET, LEAVENWORTH, KANSAS 66048



712 State Avenue, Kansas City, KS 66101 Phone: (913) 371-5300



## - Choctaw to Seneca Leavenwarth\DWG\Survey\031930-Tract 4\031930-SRVY-LE-Tract 4.dwg 1:\031930.00.01 4th St - 1:04pm Plotted by: david.janes

2023

0,

### EXHIBIT A

LANDSCAPE EASEMENT EXHIBIT

PART OF LOT 1, BLOCK 48, LEAVENWORTH K.T.

CITY OF LEAVENWORTH, LEAVENWORTH COUNTY, KANSAS

DESCRIPTION (SEE SHEET 1 FOR MAP)

TRACT 4

A Tract of land for the purpose of a Landscape Easement , being a part of Lot 1, Block 48, LEAVENWORTH K.T., a subdivision of land in the City of Leavenworth, Leavenworth County, Kansas recorded December 20th, 1854, said Tract being more particularly described by Steven C. Shafer, LS-852, with BHC, CLS 175, by metes and bounds as follows:

(Note: For course orientation the bearings in this description are based on the South line of Lot 1, having a bearing of South 78° 45' 23" West, referenced to the Kansas State Plane Coordinate System, North Zone, NAD83.)

BEGINNING at the Southeast corner of said Lot 1, Block 48;

Thence South 78° 45' 23" West, 8.50 feet, on the South line of said Lot 1;

Thence North 11° 06' 59" West, 125.33 feet;

Thence North 78° 45' 59" East, 8.50 feet, on the North line of said of Lot 1;

Thence South 11° 06' 59" East, 125.32 feet, on the East line of said Lot 1, to the POINT OF BEGINNING, said Tract containing 1,065 square feet, or 0.0245 acres.

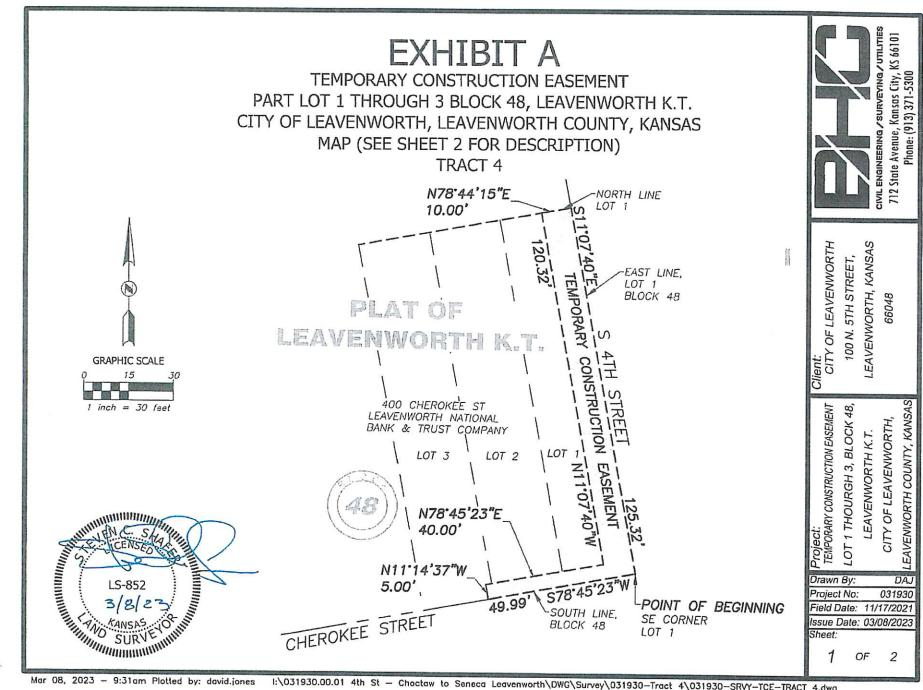


	-	-	_	-	
Sheet:	DAJ	31930	/2021	/2023	P
2		03	11/17	03/10	
OF	By:	:t No:	Date:	Date:	

Project: LANDSCAPE EASEMENT EXHIBIT LOT 1, BLOCK 48, LEAVENWORTH K.T. CITY OF LEAVENWORTH,

LEAVENWORTH COUNTY, KANSAS





2023

08,

Mar

### EXHIBIT A

TEMPORARY CONSTRUCTION EASEMENT PART OF LOT 1 THROUGH 3, BLOCK 48, LEAVENWORTH K.T. CITY OF LEAVENWORTH, LEAVENWORTH COUNTY, KANSAS DESCRIPTION (SEE SHEET 1 FOR MAP)

TRACT 4

A Tract of land for the purpose of a Temporary Construction Easement, being a part of Lot 1 Through 3, Block 48, LEAVENWORTH K.T., a subdivision in the City of Leavenworth, Leavenworth County, Kansas recorded December 20th, 1854, said Tract being more particularly described by Steven C. Shafer, LS-852, with BHC, CLS 175, by metes and bounds as follows:

(Note: For course orientation the bearings in this description are based on the South line of Lot 1, having a bearing of South 78° 45' 23" West, referenced to the Kansas State Plane Coordinate System, North Zone, NAD83.)

BEGINNING at the Southeast corner of said Lot 1 Block 48;

Thence South 78° 45' 23" West, 49.99 feet, on the South line of said Lots 1,2, and 3, Block 48;

Thence North 11° 14' 37" West, 5.00 feet;

Thence North 78° 45' 23" East, 40.00 feet;

Thence North 11° 07' 40" West, 120.32 feet, to the North line of said Lot 1;

Thence North 78° 45' 59" East, 10.00 feet, on said North line;

Thence South 11° 07' 40" East, 125.32 feet, on the East line of said Lot 1, to the POINT OF BEGINNING, said Tract containing 1,453 square feet or 0.0336 acres.



Sheet:	DAJ	31930	7/2021	8/2023	
2		٦	11/1	03/0	
OF	 6	No:	ate:	ate:	
2	5	ŭ	D		l

TEMPORARY CONSTRUCTION EASEMENT

LOT 1 THROUGH 3, BLOCK 48, LEAVENWORTH K.T. CITY OF LEAVENWORTH,

LEAVENWORTH COUNTY, KANSAS

CITY OF LEAVENWORTH 100 N. 5TH STREET, LEAVENWORTH, KANSAS 66048



712 State Avenue, Kansas City, KS 66101 Phone: (913) 371-5300

### EXHIBIT A TEMPORARY CONSTRUCTION EASEMENT PART OF LOT 17 AND 18, BLOCK 43, LEAVENWORTH K.T. CITY OF LEAVENWORTH, LEAVENWORTH COUNTY, KANSAS MAP (SEE SHEET 2 FOR DESCRIPTION) TRACT 12 POINT OF BEGINNING NORTH LINE.7 SENECA STREET S11'09'26"E **GRAPHIC SCALE** 5.00' 15 1 inch = 30 feet Z LOT 19 4TH LOT 18 STREET LOT 17 UNITED STATES OF AMERICA PUBLIC BLG SERV E DIV WEST LINE, LOT 17

Kansas City, KS 66101

LEAVENWORTH, KANSAS ient: CITY OF LEAVENWORTH 100 N. 5TH STREET,

> EAVENWORTH COUNTY, KANSA CITY OF LEAVENWORTH,

LOTS 17 THROUGH 18, BLOCK 43, Project: TEMPORARY CONSTRUCTION EASEMENT Drawn By: DAJ 031930 Project No: Field Date: 02/7/2023

Issue Date: 03/08/2023 Sheet:

OF

S78'41'07"W

5.00

## Seneca Leavenworth\DWG\Survey\031930—Tract 12\031930—SRVY—TCE—TRACT 12.dwg 2 Choctaw I:\031930.00.01 4th St -- 12:51pm Plotted by: david.jones

### TEMPORARY CONSTRUCTION EASEMENT PART OF LOTS 17 AND 18, BLOCK 43, LEAVENWORTH K.T. CITY OF LEAVENWORTH, LEAVENWORTH COUNTY, KANSAS DESCRIPTION (SEE SHEET 1 FOR MAP) TRACT 12

A Tract of land for the purpose of a Temporary Construction Easement, being a part of Lots 17 and 18, Block 43, LEAVENWORTH K.T., a subdivision of land in the City of Leavenworth, Leavenworth County, Kansas recorded December 20th, 1854, said Tract being more particularly described by Steven C. Shafer, LS-852, with BHC, CLS 175, by metes and bounds as follows:

(Note: For course orientation the bearings in this description are based on the North line of Lot 17, Block 43, having a bearing of North 78° 50' 34" East, referenced to the Kansas State Plane Coordinate System, North Zone, NAD83.)

BEGINNING at the Northwest corner of Lot 17, Block 43;

Thence North 78° 50' 34" East, 55.00 feet, on the North line of said Block 43;

Thence South 11° 09' 26" East, 5.00 feet;

Thence South 78° 50' 34" West, 49.99 feet;

Thence South 11° 18' 53" East, 120.31 feet;

Thence South 78° 41' 07" West, 5.00 feet, to the Southwest corner of said Lot 17 of said Block 43;

Thence North 11° 18 53" West, 125.32 feet, on the West line said Lot 17, to the POINT OF BEGINNING, said Tract containing 877 square feet or 0.0201 acres.



Sheet:	DAJ	031930	1/17/2021	3/08/2023	
2			-	0	١
OF	8	No	ate:	ate	
2	Srawn	Project	ield D	Q enss	

2023

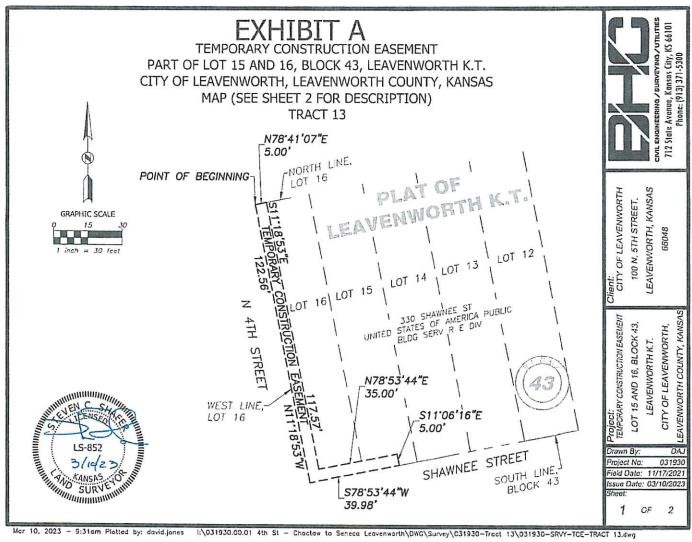
08,

Mor

Project: TEMPORARY CONSTRUCTION EASEMENT LOTS 17 THROUGH 18, BLOCK 43, LEAVENWORTH K.T.

CITY OF LEAVENWORTH, EAVENWORTH COUNTY, KANSAS





TEMPORARY CONSTRUCTION EASEMENT
PART OF LOT 15 AND 16, BLOCK 43, LEAVENWORTH K.T.
CITY OF LEAVENWORTH, LEAVENWORTH COUNTY, KANSAS
DESCRIPTION (SEE SHEET 1 FOR MAP)
TRACT 13

A Tract of land for the purpose of a Temporary Construction Easement, being part of Lot 15 and 16, Block 43, LEAVENWORTH K.T., a subdivision of land in the City of Leavenworth, Leavenworth County, Kansas recorded December 20th, 1854, said Tract being more particularly described by Steven C. Shafer, LS-852, with BHC, CLS 175, by metes and bounds as follows:

(Note: For course orientation the bearings in this description are based on the North line of said Lot 16, Block 43, having a bearing of North 78° 41' 07" East, referenced to the Kansas State Plane Coordinate System, North Zone, NAD83.)

BEGINNING at the Northwest corner of Lot 16, Block 43;

Thence North 78° 41' 07" East, 5.00 feet, on the North line of said Lot 16, Block 43;


Thence South 11° 18' 53" East, 117.57 feet;

Thence North 78° 53' 44" East, 35.00 feet;

Thence South 11° 06' 16" East, 5.00 feet, to the South line of said Lot 15;

Thence South 78° 53' 44" West, 39.98 feet, on the South line Lot 15 and 16;

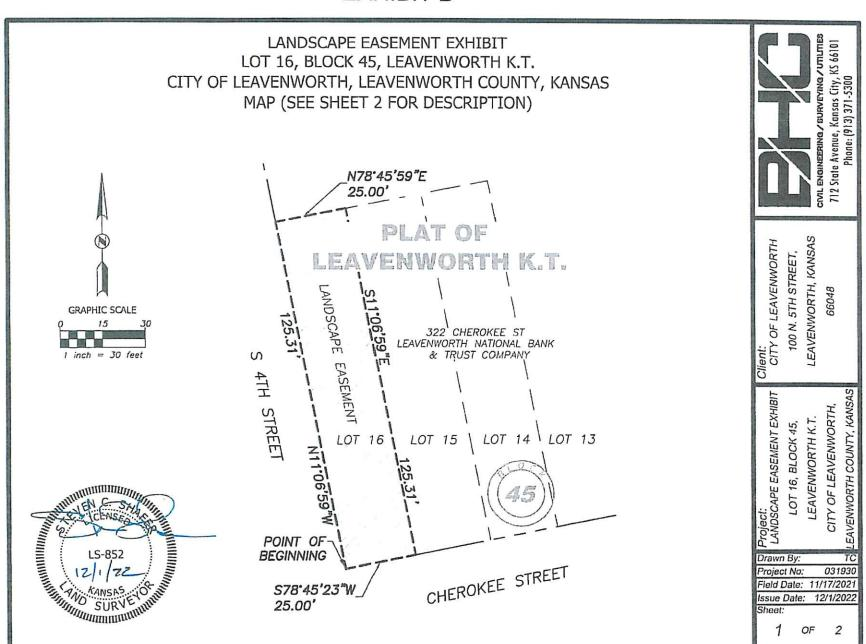
Thence North 11° 18' 53" West, 122.56 feet, on the West line of said Lot 16, to the POINT OF BEGINNING, said Tract containing 788 square feet or 0.0181 acres.



heet:	DAJ	930	021	023	Project: TEMPORARY CONSTRUCTION EASEMENT
2		031	1/17/2	3/10/2	LOT 15 AND 16, BLOCK 43,
OF	1	Vo:	te: 1	ite: 0.	LEAVENWORTH K.T.
2	W E	ect 1	1 Da	e Di	CITY OF LEAVENWORTH,

통통 및 LEAVENWORTH COUNTY, KANSAS





### LANDSCAPE EASEMENT EXIHBIT LOT 16, BLOCK 45, LEAVENWORTH K.T. CITY OF LEAVENWORTH, LEAVENWORTH COUNTY, KANSAS DESCRIPTION (SEE SHEET 1 FOR MAP)

All of Lot 16, Block 45, LEAVENWORTH K.T., a subdivision of land in the City of Leavenworth, Leavenworth County, Kansas recorded December 20th, 1854.

(Note: For course orientation, the bearings in this description are based on the West line of Lot 16, having a bearing of North 11° 06' 59" West, referenced to the Kansas State Plane Coordinate System, North Zone, NAD83.)

BEGINNING at the Southwest corner of said Lot 16, Block 45;

Thence North 11° 06' 59" West, 125.31 feet, on the West line of said Lot 1;

Thence North 78° 45' 59" East, 25.00 feet, departing said West line, to a point on the East line of said Lot 16;

Thence South 11° 06' 59" East, 125.31 feet, on said East line, to the South line of said Lot 16;

Thence South 78° 45' 23" West, 25.00 feet, on the South line of Lot 16, to the POINT OF BEGINNING, said Tract containing 3,133 square feet, or 0.0719 acres.



MANAGES AND ADDRESS OF THE PERSONS NAMED IN COLUMN TWO IS NOT THE PERSON NAMED IN COLUMN TWO IS NAM	Sheet:
NAME AND ADDRESS OF	2

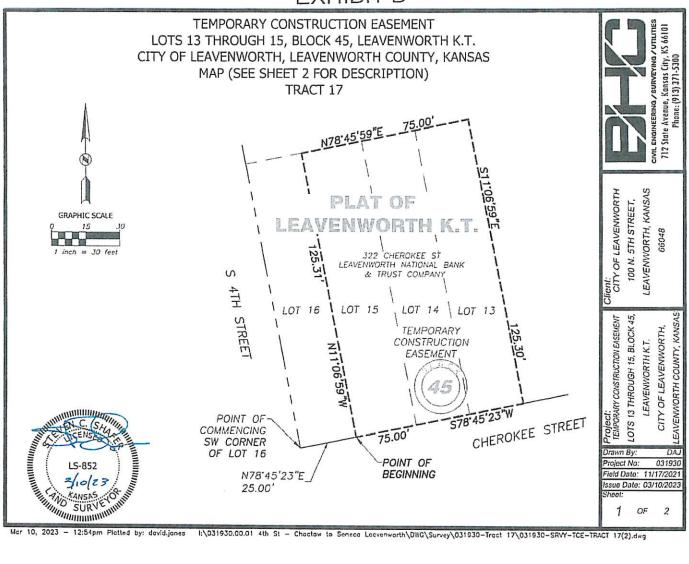
2 0F 2

Drawn By:
Project No: 0.
Field Date: 11/17

Project:
LANDSCAPE EASEMENT EXHIBIT
LOT 16, BLOCK 45, LEAVENWORTH K.T.
CITY OF LEAVENWORTH,
LEAVENWORTH COUNTY, KANSAS

Client: CITY OF LEAVENWORTH 100 N. 5TH STREET, LEAVENWORTH, KANSAS 66048

CIVIL ENGINEERING/SURVEYING/UTILITIES
712 State Avenue, Kansas City, KS 66101
Phone: (913) 371-5300



## — Chactaw to Seneca Leavenworth\DWG\Survey\031930—Tract 17\031930—SRVY—TCE—TRACT 17(2).dwg I:\031930.00.01 4th St - 1:25pm Plotted by: david.jones

### TEMPORARY CONSTRUCTION EASEMENT LOTS 13 THROUGH 15, BLOCK 45, LEAVENWORTH K.T. CITY OF LEAVENWORTH, LEAVENWORTH COUNTY, KANSAS DESCRIPTION (SEE SHEET 1 FOR MAP) TRACT 17

A Tract of land for the purposes of a Temporary Construction Easement, being part of Lots 13 through 15, Block 45, LEAVENWORTH K.T., a subdivision of land in the City of Leavenworth, Leavenworth County, Kansas recorded December 20th, 1854, said Tract being more particularly described by Steven C. Shafer, LS-852, with BHC, CLS 175, by metes and bounds as follows:

(Note: For course orientation the bearings in this description are based on the South line of Lot 16, Block 45, having a bearing of North 78° 45' 23" East, referenced to the Kansas State Plane Coordinate System, North Zone, NAD83.)

COMMENCING at the Southwest Corner of said Lot 16;

Thence North 78° 45' 23" East, 25.00 feet on said South line of Lot 16, to the POINT OF BEGINNING, said Tract herein described;

Thence North 11° 06' 59" West, 125.31 feet, on the West line of said Lot 15;

Thence North 78° 45' 59" East, 75.00 feet, on the North line of said Lots 13 through 15;

Thence South 11° 06' 59" East, 125.30 feet, on the East line of said Lot 13;

Thence South 78° 45' 23" West, 75.00 feet, on said South line of Lots 13 through 15, to the POINT OF BEGINNING, said Tract containing 9,398 square feet, or 0.2157 acres.



	_				
Sheet:	DAJ	31930	12021	/2023	
2		Ö	11/17	03/10	L
OF 2	n By:	ct No:	Date:	Date:	

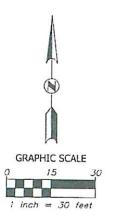
2023

10,

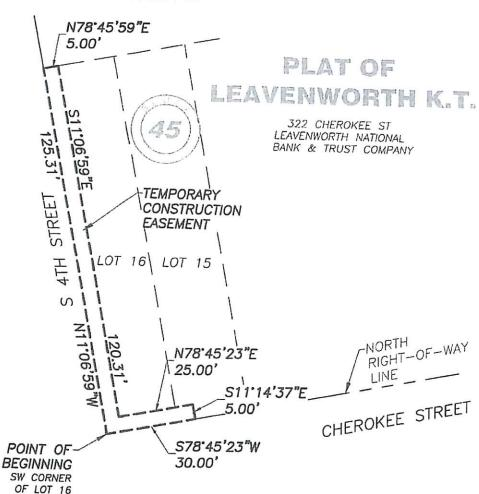
Project:
TEMPORARY CONSTRUCTION EASEMENT
LOTS 13 THROUGH 15, BLOCK 45,
LEAVENWORTH K.T.
CITY OF LEAVENWORTH,
LEAVENWORTH COUNTY, KANSAS



TEMPORARY CONSTRUCTION EASEMENT
PARTS OF LOTS 15 AND 16, BLOCK 45, LEAVENWORTH K.T.
CITY OF LEAVENWORTH, LEAVENWORTH COUNTY, KANSAS
MAP (SEE SHEET 2 FOR DESCRIPTION)
TRACT 17







CIVIL ENGINEERING / SURVEYING / UTILITIES
712 State Avenue, Kansas City, KS 66101
Phone: (913) 371-5300

Cilent: CITY OF LEAVENWORTH 100 N. 5TH STREET, LEAVENWORTH, KANSAS

LOTS 15 AND 16, BLOCK 45,
LEAVENWORTH K.T.
CITY OF LEAVENWORTH,
LEAVENWORTH COUNTY, KANSAS

 Drawn By:
 DAJ

 Project No:
 031930

 Field Date:
 11/17/2021

 Issue Date:
 03/08/2023

 Sheet:
 03/08/2023

Sneet;

1 or 2

2023

08,

### EXHIBIT A

TEMPORARY CONSTRUCTION EASEMENT PARTS OF LOTS 15 AND 16, BLOCK 45, LEAVENWORTH K.T. CITY OF LEAVENWORTH, LEAVENWORTH COUNTY, KANSAS DESCRIPTION (SEE SHEET 1 FOR MAP)

TRACT 17

A Tract of land for the purposes of a Temporary Construction Easement, being a part of Lots 15 and 16, Block 45, LEAVENWORTH K.T., a subdivision of land in the City of Leavenworth, Leavenworth County, Kansas recorded December 20th, 1854, said Tract being more particularly described by Steven C. Shafer, LS-852, with BHC, CLS 175, by metes and bounds as follows:

(Note: For course orientation the bearings in this description are based on the West line of Lot 16, having a bearing of North 11° 06' 59" West, referenced to the Kansas State Plane Coordinate System, North Zone, NAD83.)

BEGINNING at the Southwest Corner of said Lot 16, Block 45;

Thence North 11° 06' 59" West, 125.31 feet, on said West line of Lot 16, to the Northwest Corner of said Lot 16:

Thence North 78° 45' 59" East, 5.00 feet, on the North line of said Lot 16;

Thence South 11° 06' 59" East, 120.31 feet, parallel to said West line of Lot 16;

Thence North 78° 45' 23" East, 25.00 feet;

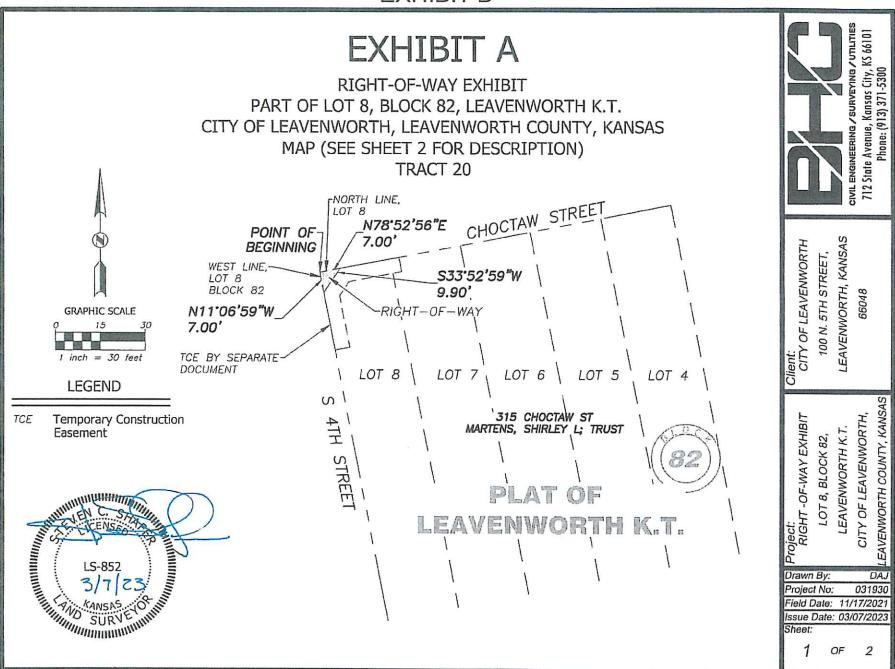
Thence South 11° 14' 37" East, 5.00 feet, to a point on the North Right-of-Way line of Cherokee Street;

Thence South 78° 45' 23" West, 30.00 feet, on said North Right-of-Way line of Cherokee Street, to the POINT OF BEGINNING, said Tract containing 653 square feet, or 0.0150 acres.



MARKON WELLOWS	CHEST CO.	Contract of the last	Name of	District of the last	
Sheet:	15	30	21	23	Project:
	a	319	1/20	1/20	TEMPORARY CONSTRUCTION EASEMENT
2		0	11/17	99/60	LOTS 15 AND 16, BLOCK 45,
OF	١	9	ë.	te:	LEAVENWORTH K.T.
2	wn B	ect A	d Da	e Da	CITY OF LEAVENWORTH,
	Dra	Proj	Fiel	Issu	LEAVENWORTH COUNTY, KANSAS





## - Choctaw to Seneca Leavenworth\DWG\Survey\031930-Tract 20\031930-SRVY-RW-TRACT 20.dwg St 1:\031930.00.01 4th 1:35pm Plotted by: david.jones

### EXHIBIT A

RIGHT-OF-WAY EXHIBIT PART OF LOT 8, BLOCK 82, LEAVENWORTH K.T. CITY OF LEAVENWORTH, LEAVENWORTH COUNTY, KANSAS DESCRIPTION (SEE SHEET 1 FOR MAP) TRACT 20

A Tract of land for the purposes of a Right-of-Way Easement, being a part of Lot 8, Block 82, LEAVENWORTH K.T., a subdivision of land in the City of Leavenworth, Leavenworth County, Kansas recorded December 20th, 1854, said Tract being more particularly described by Steven C. Shafer, LS-852, with BHC, CLS 175, by metes and bounds as follows:

(Note: For course orientation, the bearings in this description are based on the North line of Lot 8, having a bearing of North 78° 52' 56" East, referenced to the Kansas State Plane Coordinate System, North Zone, NAD83.)

BEGINNING at the Northwest corner of said Lot 8, Block 82;

Thence North 78° 52' 56" East, 7.00 feet, on the North line of said Lot 8, Block 82;

Thence South 33° 52' 59" West, 9.90 feet, to the West line of said Lot 8, Block 82;

Thence North 11° 06' 59" West, 7.00 feet, on said West line of Lot 8, Block 82, to the POINT OF BEGINNING, said Tract containing 24.50 square feet or 5.6244 acres.



Sheet:	DAJ	31930	7/2021	7/2023
2		٦	11/1	03/0
OF	37.	No:	ate:	ate:
2	1	C	Õ	ő

2023

07.

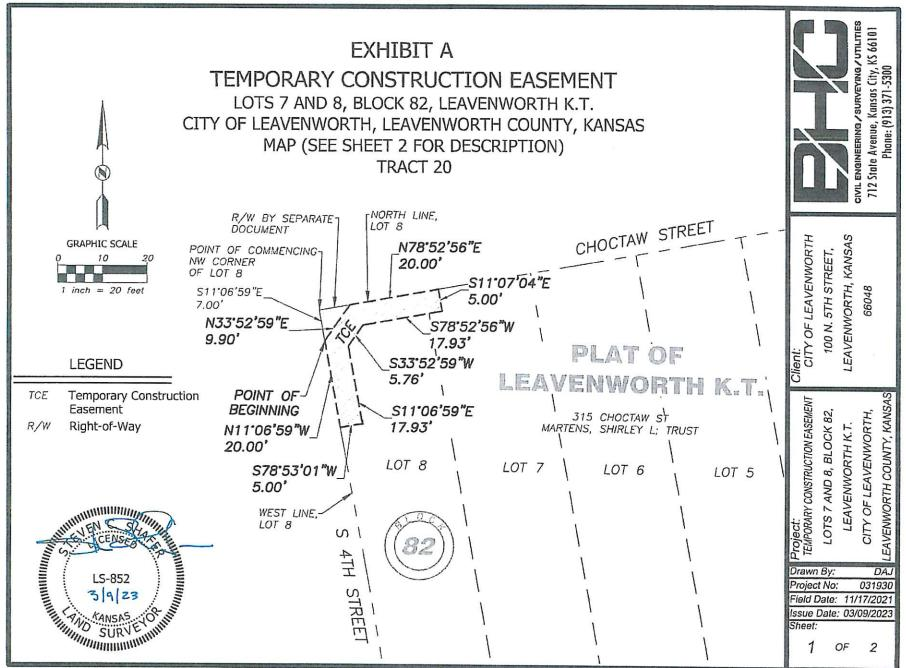
Mar

RIGHT-OF-WAY EXHIBIT LOT 8, BLOCK 82, LEAVENWORTH K.T. CITY OF LEAVENWORTH, [함께 기계 LEAVENWORTH COUNTY, KANSAS

CITY OF LEAVENWORTH 100 N. 5TH STREET, LEAVENWORTH, KANSAS

66048





### TEMPORARY CONSTRUCTION EASEMENT

LOTS 7 AND 8, BLOCK 82, LEAVENWORTH K.T.
CITY OF LEAVENWORTH, LEAVENWORTH COUNTY, KANSAS
DESCRIPTION (SEE SHEET 1 FOR MAP)
TRACT 20

A Tract of land for the purposes of a Temporary Construction Easement, being a part of Lots 7 and 8, Block 82, LEAVENWORTH K.T., a subdivision of land in the City of Leavenworth, Leavenworth County, Kansas recorded December 20th, 1854, said Tract being more particularly described by Steven C. Shafer, LS-852, with BHC, CLS 175, by metes and bounds as follows:

(Note: For course orientation the bearings in this description are based on the West line of Lot 8, Block 82, having a bearing of South 11° 06' 59" East, referenced to the Kansas State Plane Coordinate System, North Zone, NAD83.)

COMMENCING at the Northwest corner of Lot 8, Block 82;

Thence South 11° 06' 59" East, 7.00 feet, on the West line of said Lot 8, to the POINT OF BEGINNING of said Tract herein described;

Thence North 33° 52' 59" East, 9.90 feet, to the North line of said Lot 8;

Thence North 78° 52' 56" East, 20.00 feet, on the said North line;

Thence South 11° 07' 04" East, 5.00 feet;

Thence South 78° 52' 56" West, 17.93 feet;

Thence South 33° 52' 59" West, 5.76 feet;

Thence South 11° 06' 59" East, 17.93 feet;

Thence South 78° 53' 01" West, 5.00 feet, to the West line of said Lot 8;

Thence North 11° 06' 59" West, 20.00 feet, on said West line, to the POINT of BEGINNING, said Tract containing 229 square feet or 0.0053 acres.

Client:



			_		
Sheet:	DAJ	031930	7/2021	9/2023	
2			11/1	03/0	
OF 2	n By:	ct No:	Date:	Date:	

2023

60

Mar

Project:
TEMPORARY CONSTRUCTION EASEMENT
LOTS 7 AND 8, BLOCK 82,
LEAVENWORTH K.T.
CITY OF LEAVENWORTH,

LEAVENWORTH COUNTY, KANSAS

